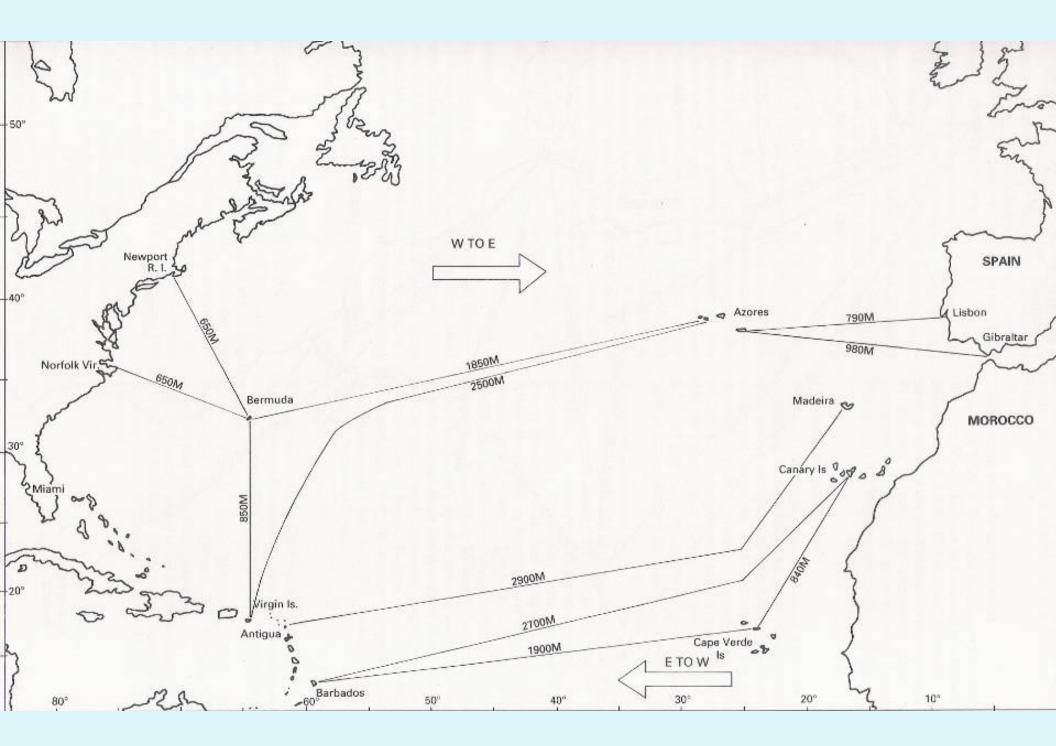
## **Sailing into Retirement**

Bill and Judy's "Most Excellent Adventure"















BEAUFORT FORCE 8 WIND SPEED: 34-40 KNOTS

SEA: WAVE HEIGHT 5.5-7.5M (18-25FT), MODERATELY HIGH WAVES OF GREATER LENGTH, EDGES OF CREST BEGIN TO BREAK INTO THE SPINDRIFT, FOAM BLOWN IN WELL MARKED STREAKS ALONG WIND DIRECTION.






















































































































































































































iPad ᅙ

12:26 PM

⊁ 94% 🔳

\* \* \* \*

C Sections

Page 1 of 3

Next »


## THE WALL STREET JOURNAL. THURSDAY, APRIL 25, 2013

Welcome, Judith Stellin

× on... Middle Assoc oken BEI With landm ss the the no was de the on Public of rub scatte Allies Pre er Its regim CV activis eppo destru Mosqu heart eks Unesc r II ns It v over a rs mosqu dustrial damag launch A picture taken on April 16, left, shows the intact minaret of Aleppo's Umayyad Mosque. President Bashar Assad's regime and anti-government activists traded blame for an attack that destroyed the minaret Wednesday. protes ound hina's count L. to R.: AFP/Getty Images, Associated Press and m Suspect Snubs Article Continues...





































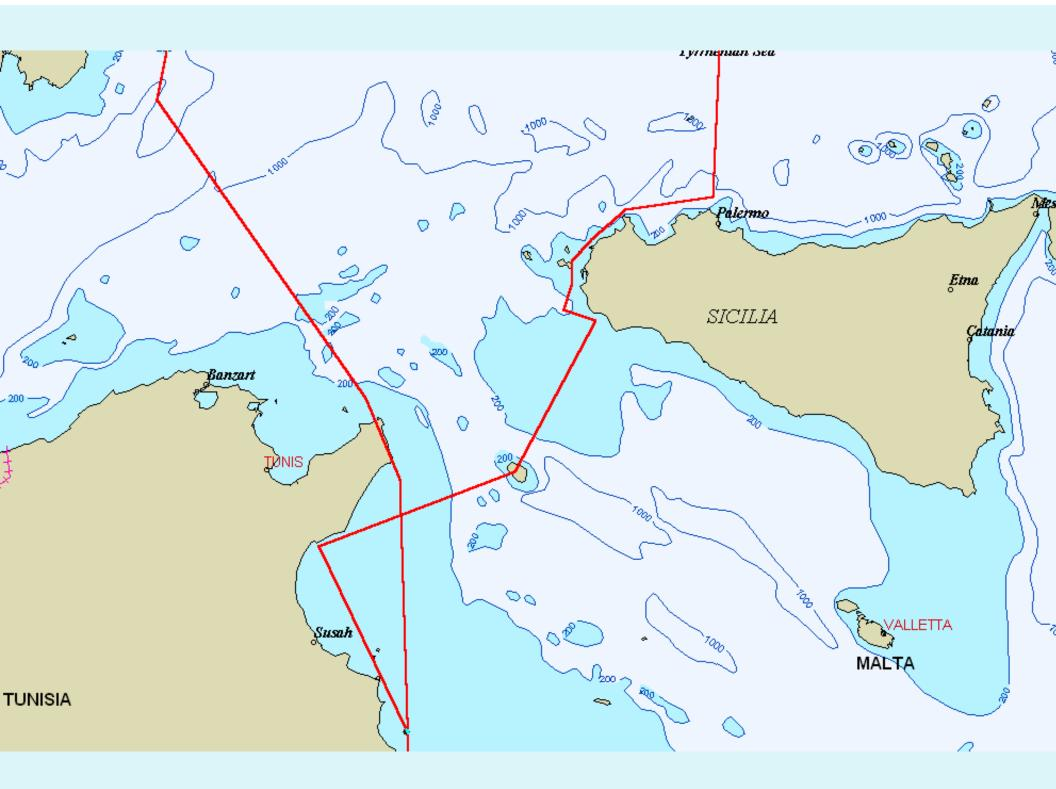

























































Data SIO, NOAA, U.S. Navy, NGA, GEBCO © 2009 Europa Technologies © 2009 Tele Atlas US Dept of State Geographer 20°15'23 67" N 5°50'07 68" E



N

•

( ())

+


Eye alt 8016.93 km














## Thanks for coming